

AÍNSA, ANCIENT TOWN OF THE KINGDOM OF SOBRARBE

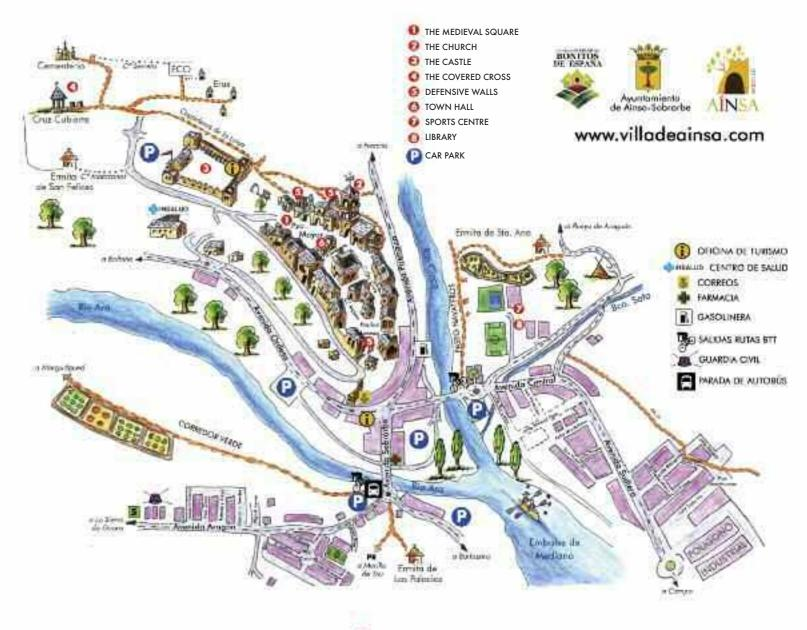
At an altitude of 589mts above sea level and with a population of 2000, Ainsa sits in the perfect position between the Ordesa and Monte Perdido National Park, the Canyons and Sierra de Guara Natural Park and the Posets-Maladet Natural Park.

Ainsa has a lot to offer in terms of tourism and commerce. The modern retail area down below grew up around the cross roads and is clearly different from the Ancient medieval Town which has earned itself the accolade: "Historic Artistic Monument".

Today its municiple zone is made up of 22 villages which offer a treasure trove of places to visit : Arcusa, Arro, Banastón, Camporrotuno, Castejón de Sobrabe, Castellazo, Coscojuela de Sobrarbe, El Coscollar, Gerbe, Griebal, Guaso, Javierre de Olsón, La Pardina, Las Bellostas, Latorre, Latorrecilla, Mondot, Morillo de Tou, Olsón, Paules de Sarsa, Santa María de Buil and Sarsa de Surta.

As far as history goes, the year 724 is recorded as the time of the Reconquest of Ainsa under the command of Garci Ximeno. Having fled the Muslim regime of the time, Ximeno rallied his Christian troops and marched on Ainsa intent on recapturing it. According to legend, it was a burning cross appearing in an oak tree that gave the Christian army the inspiration and courage they needed to win the battle and take back the town. The victory is commemorated bi-annually with a street theatre representation: "La Morisma".

Throughout the course of history various monarchs have bestowed many privileges on Ainsa. In 1124 Alfonso 1st gave it a Fayre licence, customs and excise powers and the right to appoint its own judiciary system.



The square reportedly dates from the 12th-13th Centuries (the town's boom period). It was the setting for numerous Fayres and markets and its characteristic medieval dimensions make it one of Spain's finest and possibly the only one to have kept most of its original buildings. Its most striking features are its porches. The square's style is typically Romanesque, with its semi-circular arches, although some are pointed and it's difficult to find any two the same. The houses surrounding the square are of a similar style and their roofs, which were originally Stone slab, have been replaced by traditional roof tiles. Two communal wine presses can be found underneath the porches.

The rest of the houses grew up around the two main streets that lead off the square and meet up down at the Plazeta de San Salvador (which gets its name from the old church next to it, of which there are few remains), they are Calle Mayor (also called Gonzalo I) and Calle de Sta. Cruz.

The Parish church takes its name from Santa Maria. With its bare, austere style, I'ts one of Sobrarbe's most remarkable religious buildings. It dates from the end of the 11th century when building started and was finished around the middle of the 12th century. The tower fulfilled religious and military functions, the latter due to its strategic position and considerable height.

THE CASTLE

This impressive Stone fort was originally surrounded by a moat only crossable by a draw-bridge, giving access to a large interior parade ground. Of the four towers that stand at its corners, the 11th century Torre de Homenaje stands out as the most significant.

Other features include the semi-circular arches supporting the raised walk way that runs around three sides of the fort.

THE COVERED CROSS

A small circular temple built in 1655 as a commemorative monument to the recapturing of Ainsa in the battle against the Moors. It shelters the cross in the oak, symbol of Sobrarbe and the first quadrant of the coat of arms of Aragon.



Most of the original walls remain, though they are largely hidden behind house walls on the inner side of the fortifications. You can still see five of the seven gates that existed in the two walled areas: Portal de Abajo, Portal de Afuera, Portal Alto, Portal de Tierra Glera y Portal del Callizo.

MUSEUMS:



👩 ECOMUSEO OF PYRENEAN FAUNA. Audiovisuals, models, mock-up of a woodland floor, shelter for Pyrenean fauna...

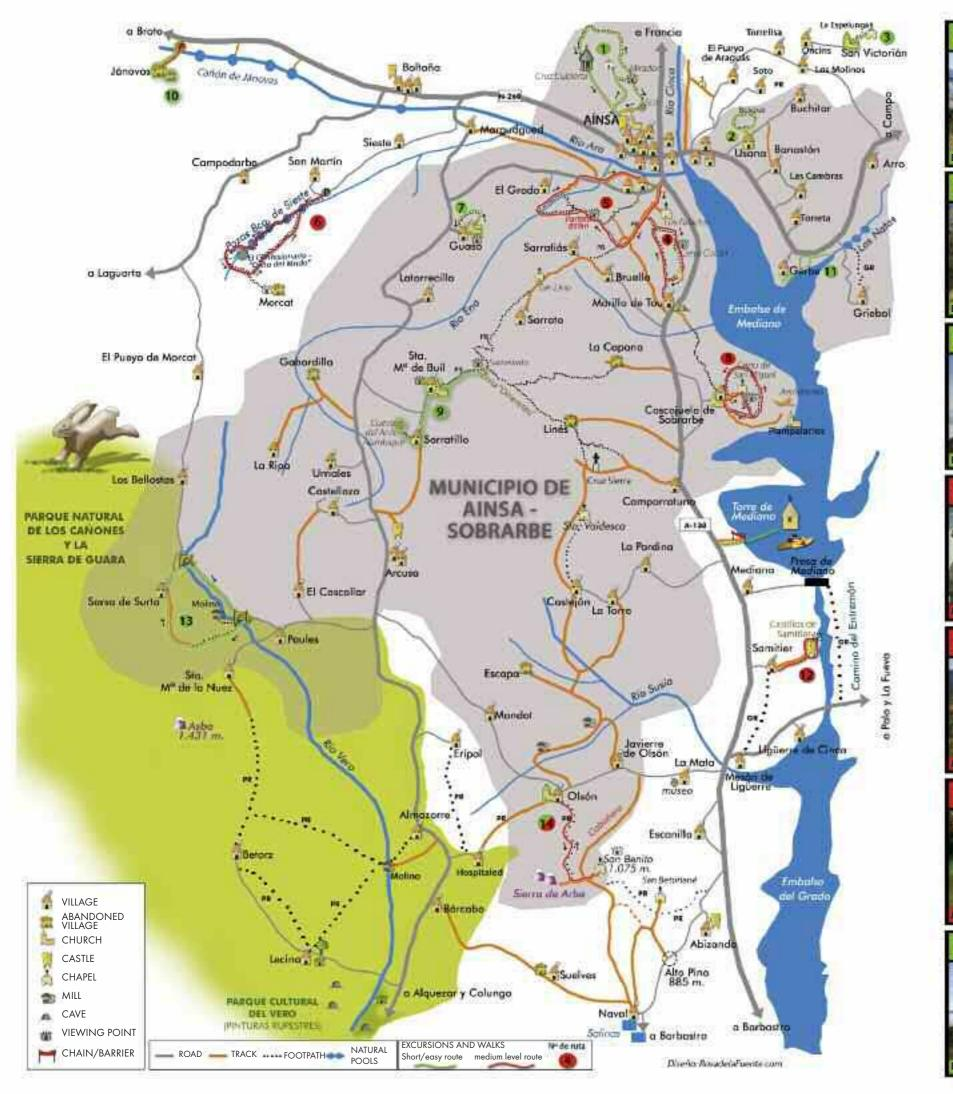
👩 MUSÉE DES ARTS ET MÉTIERS TRADITIONNELS: collection d'objets en rapport avec les anciens métiers traditionnels.

THE MEDIEVAL SQUARE

THE CHURCH

DEFENSIVE WALLS

👩 TRADITIONAL ARTS AND CRAFTS MUSEUM .A fascinating collection of traditional objects and tools used by craftsmen in bygone trades.



•	THE CINCA VIEWING
EASY/SIGNED	Spectacular bird's eye views of the lley, the Pyrenees and the old tow 2 options: * Short (Eco): 1,5 km - Climb: 33 mt - Time: 30 mn. * Long (The covered cross): - 4 km - Climb: 115 m - Time: 1h30.
2 EASY/SIGNED	USANA Wander through the streets and p this charming village and discover nooks and crannies on a pleasant Optional: Walk up to the Woods a signed trail. - From 500 mts to 1,5 km - Climb: 50 mts. - Time: From 30 mn to 1h30.
3 EASY/SIGNED	SAN VICTORIÁN AND LA ESPELUNGA San Victorián dates from the 6th c is the oldest monastery on the Ibe sula. It sits in a very special place of the Peña Montañesa and enjo cent views. If you feel like a walk you can go to pelunga chapel. (PR) - 3,8 km there and back - Climb: 200 mts. - Time: 1h30 to 2h.
4 MOUX MEDIUM/SIGNED	CERRO DE COTÓN Start at the bridge over the River Ara an to discover the Cerro de Cotón and the Tower of Tou. Impressive panoramic vit top of the hill. Option of a shorter circuit from Morillo ter: 5,5 km.). * From Aínsa: - 8,5 km. - Climb: 250 mts - Time: 2h30 to * From Morillo de Tou (camp site): - 5,5 - Climb: 230 mts - Time: 2h to 2h5
MEDIUM/SIGNED	PARTARA - ENA RIVE The same starting point as No.4 bu to Partara (859 mts). Sit on the bench at the top and tivews of the Pyrenees. The way dow it follows the warm waters of the Avoid this route in heavy rainfall of rises. - 9,3 km. - Climb: 250 mts. - Time: 3 to 4 h.
6 MEDIUM/SIGNED	BARRANCO SIESTE COÑO DEL MUNDO Take river shoes and swimming co cause you'll be going up through ficent San Martín natural poo Confesionario waterfalls (Coño d You can either go back along a po (longer) or the same way you can - 5,5 km. - Climb: 250 mts. - Time: 3h to 4 h.



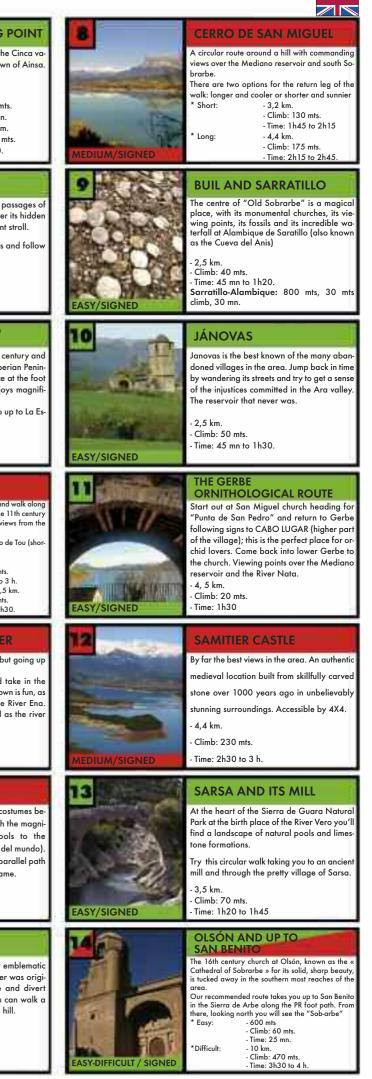
ASY/SIGNED

One of central Sobrarbe's most emblemation spots. This low, four arched tower was originally built as a place to curse and diver storms away from the area. You can walk of circuit that takes you around the hill.

GUASO TOWER

- 1,5 km. - Climb: 100 mts.

1,5 km. Climb: 100 mts. Time: 45 mn to 1 h.



 \searrow